
Photo Plates – Englishman River Storage Feasibility, Shelton Lake Option. June 2012.



| <ul> <li>7. Looking downstream (north) on<br/>South Englishman River, from a<br/>point 165 m upstream of its<br/>confluence with the Englishman<br/>mainstem.</li> <li>July 23, 2007.</li> <li>Discharge is 0.550 m<sup>3</sup>·s<sup>-1</sup>, or about<br/>19% of mean annual discharge.</li> </ul> |
|---|
| 8. Looking downstream (north) on<br>South Englishman River, from the<br>same location as in Photo 7.<br>July 13, 2007.<br>Discharge is 0.068 m <sup>3</sup> ·s <sup>-1</sup> , or<br>2.5% of mean annual discharge.   |
| <ul> <li>9. Looking downstream (north) on<br/>South Englishman River, from the<br/>same location as in Photo 7.</li> <li>July 29, 2009.</li> <li>Discharge is 0.018 m<sup>3</sup>·s<sup>-1</sup>, or<br/>0.6% of mean annual discharge.</li> </ul>  |



10. Upstream view of typical riffle habitat, Reach 1, South Englishman River (0.6% MAD, August 20, 2009).



11. Upstream view of typical glide habitat, Reach 1, South Englishman River (0.6% MAD, August 20, 2009).



12. Upstream view of typical pool habitat, Reach 1, South Englishman River (0.6% MAD, August 20, 2009).




14. Upstream view of typical glide habitat, Reach 2, South Englishman River (0.6% MAD, August 20, 2009).



13. Upstream view of typical riffle habitat, Reach 2, South Englishman River (0.6% MAD, August 20, 2009).




15. Upstream view of typical pool habitat, Reach 2, South Englishman River (0.6% MAD, August 20, 2009).



20. Upstream view of typical glide habitat, Reach 4, South Englishman River (0.6% MAD, Aug 20, 2009).

21. Upstream view of typical pool habitat, Reach 4, South Englishman River (0.6% MAD, Aug 20, 2009).









40. Closed electrofishing site on South Englishman River, 85 m downstream of Centre Creek (September 22, 2009).



41. Catch electrofished during first pass through site pictured in photo 40, September 22, 2009.





42. Closed electrofishing site on South Englishman River, 60m upstream of Centre Creek (September 30, 2008).



44. Closed electrofishing site on South Englishman River, 600m upstream of Centre Creek (September 22, 2009)

43. Juvenile Steelhead (2 age classes), Coho, and Chinook sampled from site pictured in photo 42, September 30, 2008



45. Chinook fry sampled from South Englishman River site pictured in photo 44, September 22, 2009.